

Florida Department of Transportation
DISTRICT SIX CONSTRUCTION

Miami-Dade & Monroe counties



State Road (SR) 25/US 27/Okeechobee Road Corridor Wide Construction Update

Below is a list of ongoing construction activities and lane closure information for each project segment.

ONGOING CONSTRUCTION ACTIVITIES

Segment One: From the Broward County Line to west of Florida's Turnpike

- Performing drainage work along:
 - Southbound Okeechobee Rd
 - Frontage Rd
- Installing: grass throughout the project, light bases and poles along Okeechobee Rd, Intelligent Transportation System conduits along northbound Okeechobee Rd, and fencing along northbound Okeechobee Rd
- Performing and paving roadway widening along Okeechobee Rd and Frontage Rd
- Placing concrete pavement at various intersections:
 - Krome Ave
 - NW 154 St
- Applying the final surface treatment and smoothing the completed concrete pavement at the intersection of Okeechobee Rd and NW 154 St
- Reconstruction of the curve along southbound Okeechobee Road
 - Demolition activities are underway

General Lane Closures

- Continuous single lane closure along Okeechobee Rd inside lane from the Broward County Ln to north of NW 154 St
- Nighttime construction activities are taking place from 6 p.m. to 5:30 a.m.
- Temporary single lane closures south of NW 154 St, in both directions, between the nonpeak hours of 9 a.m. and 3:30 p.m.
- Temporary shoulder closures along SR 25/US 27/Okeechobee Rd, in both directions, from 8 a.m. to 5 p.m.
- Temporary detours along Frontage Road during non-peak hours

Segment Two: From east of NW 107 Avenue to east of NW 116 Way

• Performing roadway widening and drainage installation work along Okeechobee Rd, NW 116 Way/Hialeah Gardens Blvd, NW S River Dr and Frontage Rd

- Installing the following:
 - Sewer pipe and temporary lighting at Okeechobee Rd
 - Permanent signage, temporary traffic signals and Intelligent Transportation Systems along Frontage Rd
 - Permanant light poles, sidewalk adjustments and temporary traffic signals along Hialeah Gardens Blvd
 - Bridge walls
- Pile driving operations and bridge construction at:
 - NW 116 Way Bridge
 - Okeechobee Rd and NW 98 Ave
 - Okeechobee Rd and NW 114 St

General Lane Closures

- A single lane closure along NW 116 Way from Frontage Rd to W 68 St, in both the northbound and southbound direction.
- A single lane closure along Okeechobee Rd from NW 92 Ave to NW 107 Ave, in both the northbound and southbound direction.
- Traffic shift for all southbound lanes at the NW 116 Way Bridge. Travel lanes are reduced to two lanes in each direction along the bridge between Okeechobee Road and NW South River Drive.

Closures will take place Monday through Saturday during the following hours:

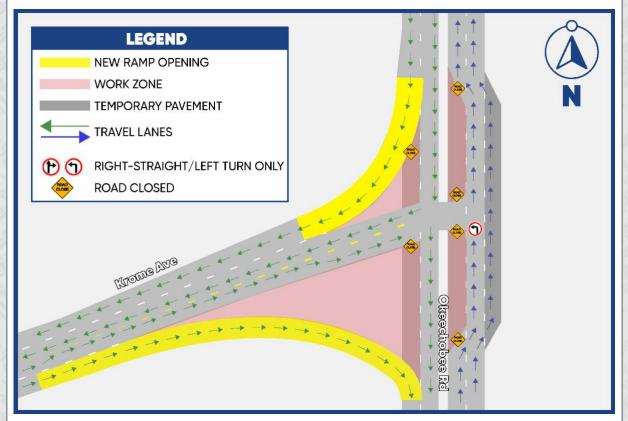
- 9 p.m. to 5:30 a.m. on weekdays
- 11 p.m. to 7:30 a.m. on weekends

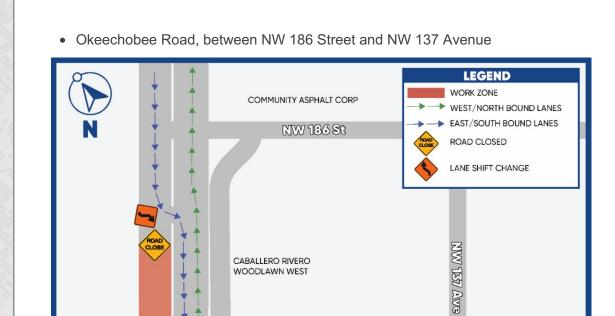
PLEASE NOTE THAT SCHEDULES MAY CHANGE DUE TO WEATHER OR UNEXPECTED CONDITIONS.

CURRENT TRAFFIC PATTERNS AND LANE CLOSURES

Segment One:

Okeechobee Road and Krome Avenue Intersection





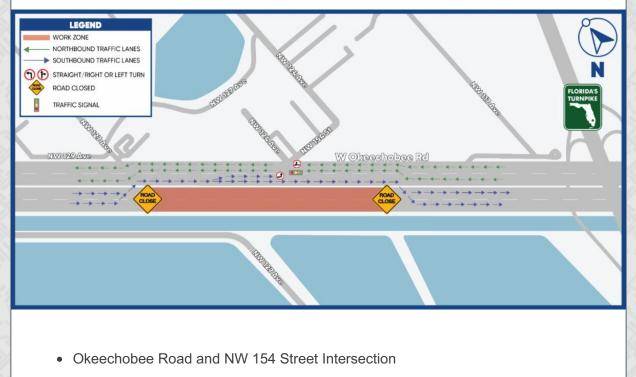
NW 178 St

MUSLIM CEMETERY OF SF

• Okeechobee Road, between NW 127 Avenue and NW 117 Avenue

Promares Ref

W Okeechobee Ros

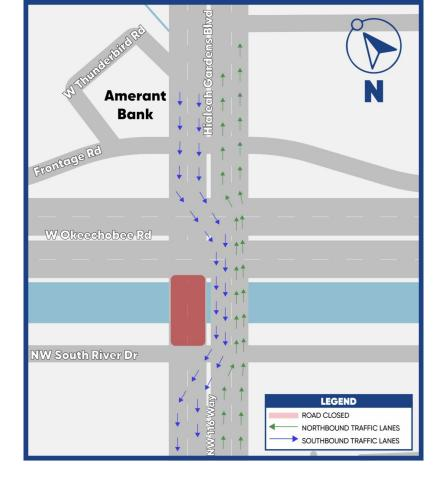




Segment Two:

• NW 116 Way Bridge Traffic Shift

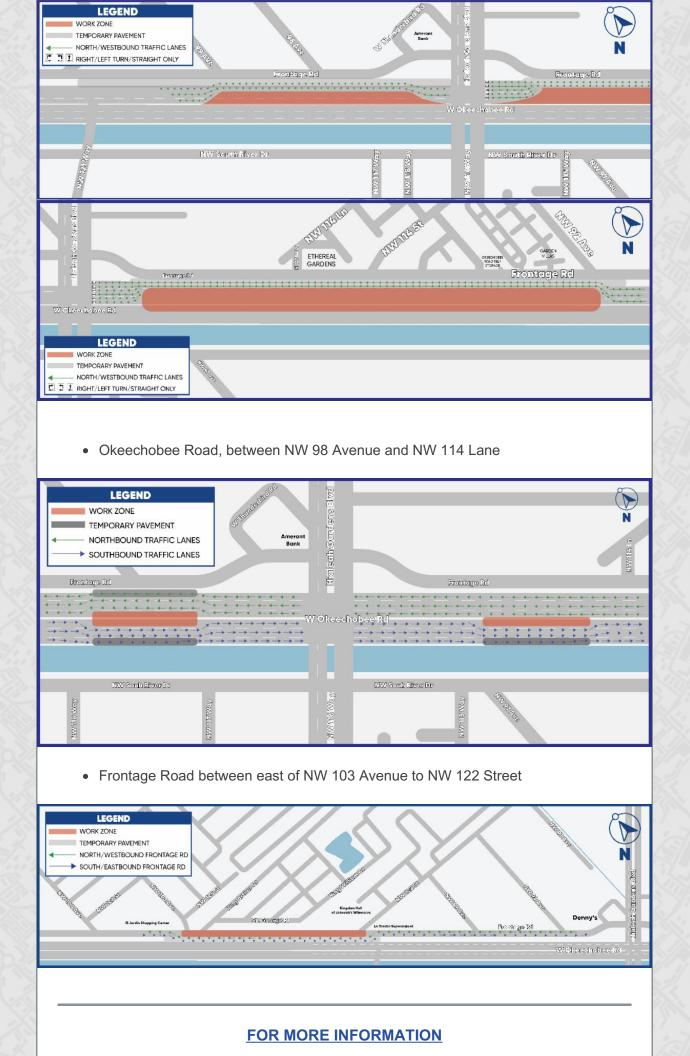
Watch the Video!

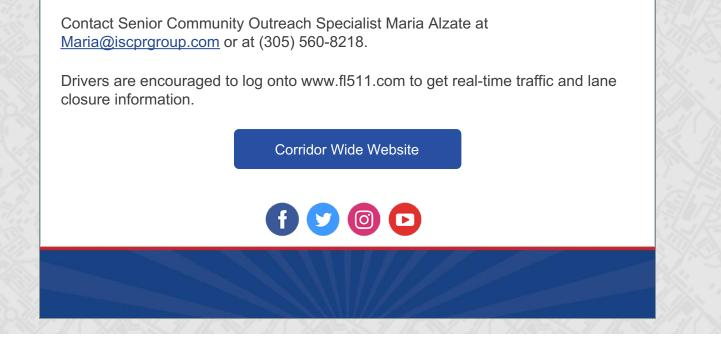


• Southbound Hialeah Gardens Boulevard from W 68 Street to Frontage Road



Northbound Okeechobee Road between NW 99 Avenue and NW 92 Avenue





Florida Department of Transportation, District Six | 1000 N.W. 111 Avenue, Miami, FL 33172

<u>Unsubscribe monica@iscprgroup.com</u> <u>Constant Contact Data Notice</u> Sent bymaria@iscprgroup.com